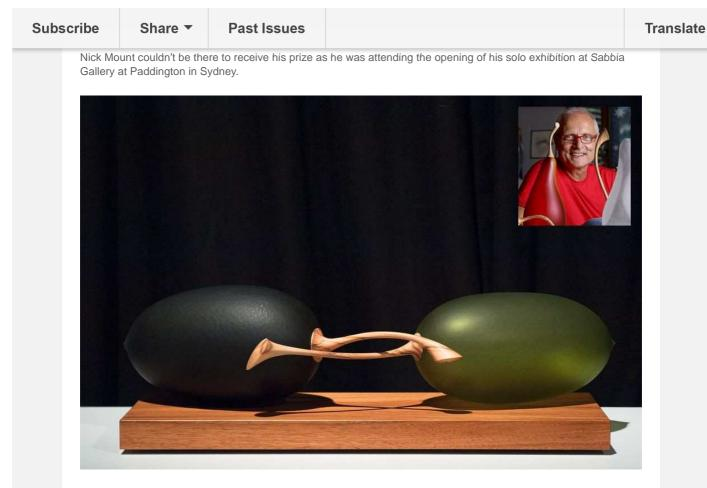


\$31,000 PARK LANDS ART PRIZE - AND THE WINNERS ARE.....

The winner of the \$20,000 first prize in the second biennial Adelaide Park Lands Art Prize, Leabrook's Nick Mount "will be very disappointed" that he missed out on attending the exhibition opening, according to his daughter Peta Mount.

Around 200 invited guests were on hand last night (Friday 15 April) for the official opening of the 2016 Park Lands Art Prize at the Adelaide Festival Centre 'Art Space'.

Nick Mount's first-prize winning entry (pictured below) was last to be announced, after ten others each received \$1,000 "Commendation" prizes. The 59 finalists on display left our compere, John Schumann, feeling "fascinated, exhilarated and awed".



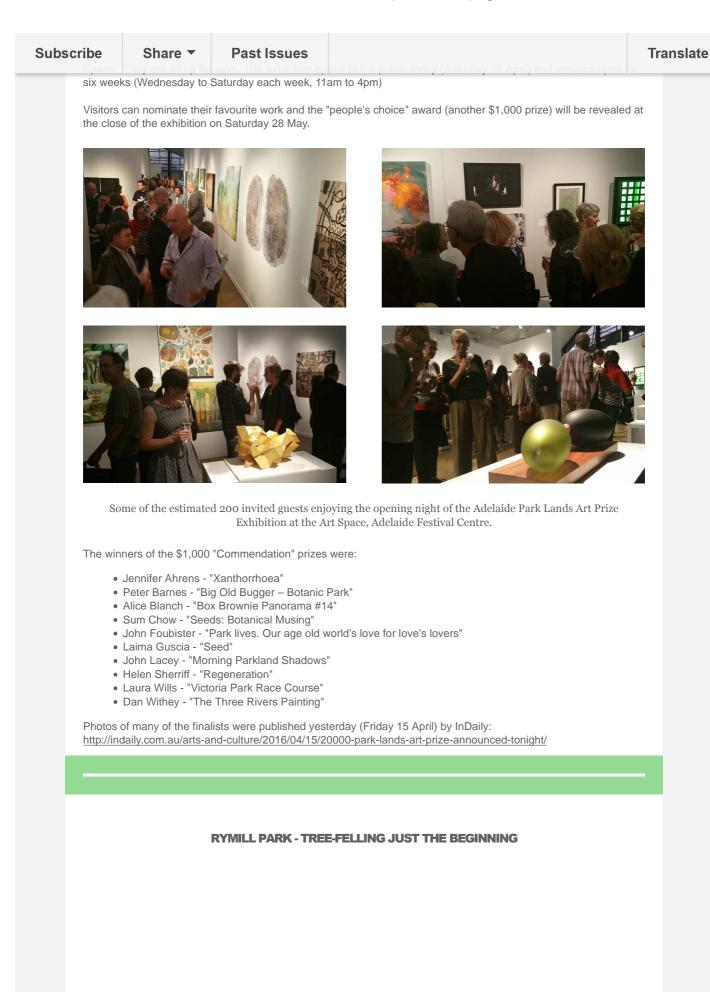
The first-prize winning entry, "Wakefield and East: A Still Life" (photo by Lara Merrington) and [inset] the artist Nick Mount. The name of the glass sculpture refers to the grove of ancient olive trees in Ityamai-itpina (Park 15) near the corner of Wakefield Rd and East Terrace.



Peta Mount accepting the \$20,000 first prize on behalf of her father, Nick Mount from (at right) Hamish Ramsay of the Adelaide Park Lands Preservation Association. (Photo by Lara Merrington).

The second biennial Adelaide Park Lands Art Prize carries total prize money of \$31,000, making it one of the richest prizes in SA.

From 202 entries, 59 art works made it through as "finalists". All 59 are now on display at the Festival Centre Art





Felling of trees in Rymill Park on Tuesday 5th and Wednesday 6th April was just an initial step in what will be construction of a deep trench through Rundle Park and Rymill Park to accommodate an extension of the O-Bahn busway, linking it from Dequetteville Terrace to Grenfell Street.

Despite the urgent appeals of hundreds of South Australians to the Premier and the Transport Minister to prevent this carnage, neither Minister publicly contemplated any alternative option to achieve their aim of improving busway access to the city.

APPA was among many groups and individuals suggesting alternatives, but none of our members or supporters (to our knowledge) received even the courtesy of a considered response to their suggestions. The Ministerial responses (if any) <u>focussed only on transport issues</u>, never the value of what was to be destroyed in the process.








Now that the trees are out of the way, the earthworks are next. In the coming weeks and days the public will see the extent of what's been long proposed and planned.'

Many people still mistakenly believe that the project is for a "tunnel". The reality is that the Government is now digging a trench. The trench will be only partly covered. The busway will emerge to ground level adjacent to the Rymill Park lake, with buses every few minutes forever shattering the tranquility of this formerly-favourite Adelaide Park Lands location.

We wish that there was something we could do, but (as <u>we reported in the March e-Gazette</u>) the battle was lost in February when the Development Assessment Commission granted Minister Mullighan his wishes.







If you're angry, upset, or disappointed about this: TAKE ACTION.

A WOLF GUARDING THE SHEEP: 'RENEWAL SA' & the OLD R.A.H.





Would you put a wolf in place to guard a flock of sheep?

"Renewal SA" is the State Government's real estate agency.

In its own words Renewal SA exists "to facilitate unique development opportunities for the private sector through access to government land holdings."

That means that it looks upon any vacant, Government land as an opportunity to sell it.

Last year, the <u>Independent Commissioner Against Corruption</u> found there was "maladministration" in a 2013 deal in which Renewal SA sold Government land at Gillman without a public tender.

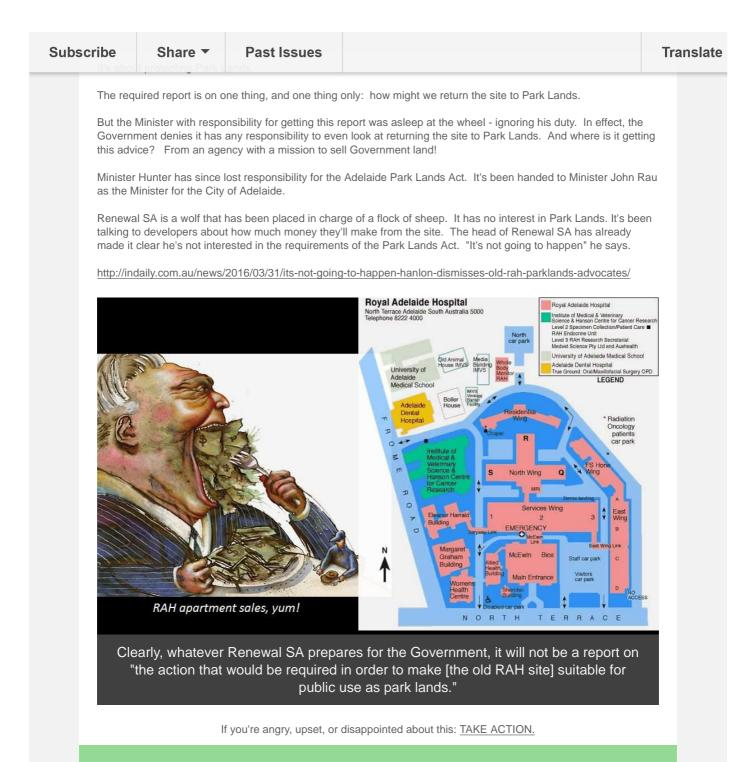
Now, believe it or not, Renewal SA has been named as the agency that will prepare a report on "the action that would be required in order to make [the old RAH site] suitable for public use as park lands."

The <u>Adelaide Park Lands Act 2005</u> requires the Government to get such a report. However, documents obtained through a Freedom of Information request by Greens MP Mark Parnell indicate that the Government has been trying to dodge this responsibility.

Former Minister for the Adelaide Park Lands Act, Ian Hunter last year told the Adelaide Park Lands Preservation Association that returning the site to Park Lands wouldn't even be considered until after the Government had assessed world-wide commercial interest in the site.

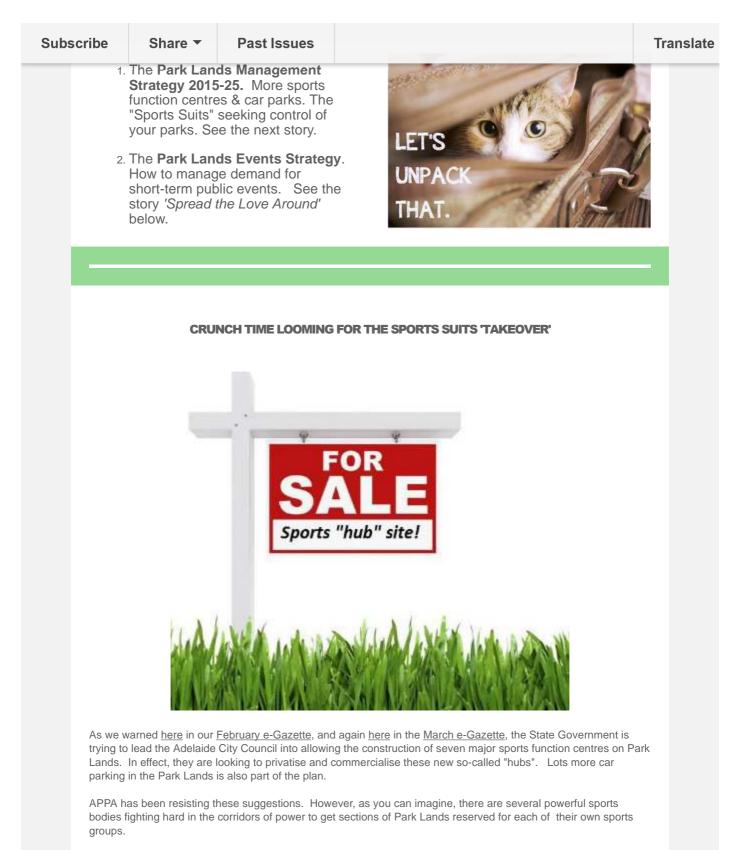
After being alerted by APPA's inquiries, FOI documents now reveal that Minister Hunter's advisers told him he could safely *outsource* his duty to get a report on returning the old RAH site to Park Lands. His advisers told him that the required report could be written by Renewal SA, which is "managing the potential future development of the site".

Let's get this straight. The report that is required is NOT a report on commercial interest in the site. The report does not need to compare any commercial use to Park Lands use. That is not the point of the Adelaide Park Lands Act. The Adelaide Park Lands Act is not about selling Park Lands, or gauging commercial interest in Park Lands.



TWO COUNCIL PARK LAND STRATEGIES - WHAT THE HECK?

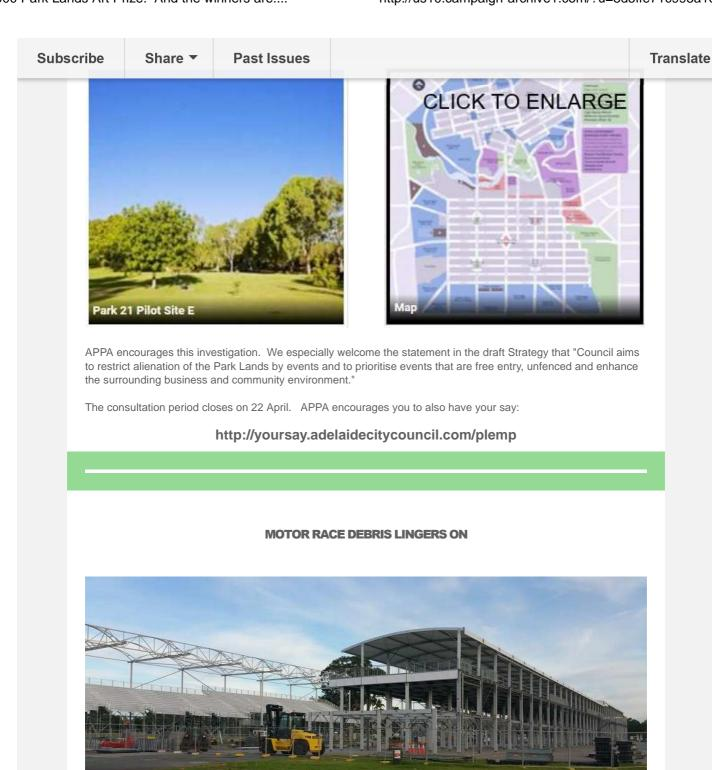
Don't be confused (like we were, at first). The Adelaide City Council is developing (and has consulted the public on) two separate Park Lands Strategies. One is really important and long-term, with big risks to the Park Lands. The other one is lower-key, and a pretty sensible initiative. But we need to look at them separately.



On Monday 9 May, the Park Lands Authority has called a special meeting to try to thrash out a resolution before it finalises its *Park Lands Management Strategy 2015-25*. The meeting at 5.30pm in the Colonel Light Room could represent a battle ground: special interests versus the public interest.

It's a public meeting. We hope you can attend and show your support for keeping Park Lands public.

		SHORT-TERM EVENTS	: SPREAD THE LOVE AROUND	
		enjoying the Park Lands eit e year in a variety of Park L	ther as casual visitors or attending one of the many events .ands locations.	
Some misinformed commentators spread the lie that the Park Lands are mostly empty and little used. In fact the opposite is the case, with an estimated 8.87 million visitors per year.				
some pa grass of	arts from being "lov ten needs to be re	ved to death". There are, o	mand for Park Lands event locations with a need to prevent f course, risks of damage from large crowds of people, and trodden in a short space of time. This is especially true after ge and car racing events.	
Victoria	Square. Sensibly,		Rymill Park, Rundle Park, and Victoria Park, along with at whether some other parts of the Park Lands (with large paces.	
	Sector of			
100				
			The second s	
Park	24 Pilot Site A		Park 25 Pilot Site B	
			A REAL	
2				
S.C.	1 - Barrett	Contraction of the second		
Park 2	27 Pilot Site C		Park 27 Pilot Site D	

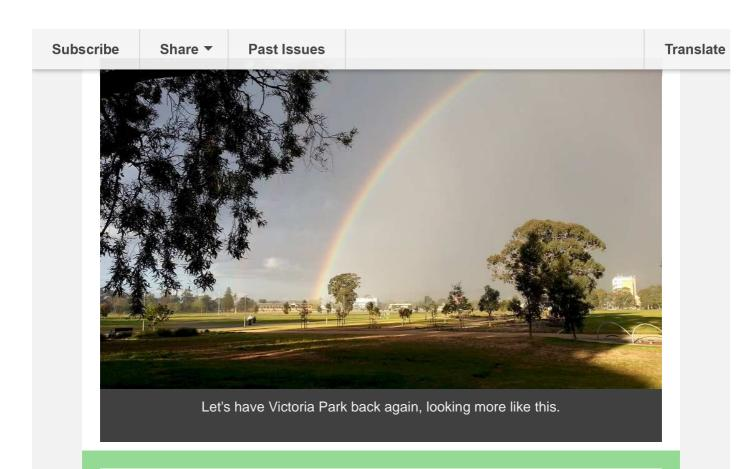


How long does it take to get rid of temporary grandstands and fencing?

The Clipsal 500 event finished on Sunday 6 March. This picture was taken almost seven weeks later, on Thursday 14 April.

APPA has asked Adelaide City Council for a copy of any permit that it issues to the SA Motor Sport Board to occupy Victoria Park/ Pakapakanthi (Park 16). We'd like to know whether the Council is being generous in allowing such a long time to dismantle the facilities, or whether the organisers are taking longer than permitted to return the site to Park Lands.

Although the event itself lasts only four days, large parts of Victoria Park is off limits to the public for a very great deal longer - something in excess of four months annually. No other event in the Park Lands has anywhere near that impact. If you're angry, upset, or disappointed about this: <u>TAKE ACTION</u>.

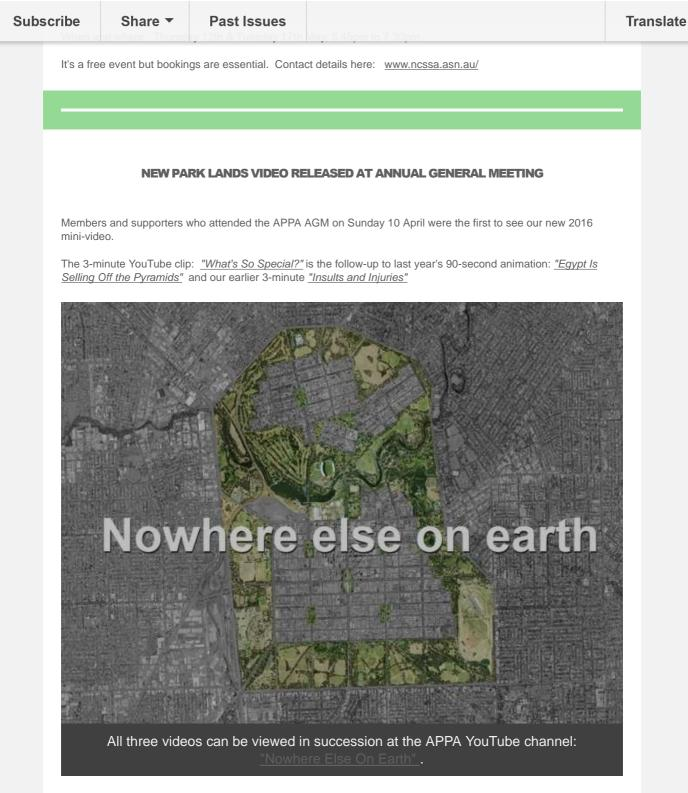


FREE GUIDED TOUR: PARK LANDS AFTER DARK



The Nature Conservation Society of SA is inviting you to go for a nocturnal walk through the Park Lands looking for possums, bats, water rats, owls, nightjars and other creatures.

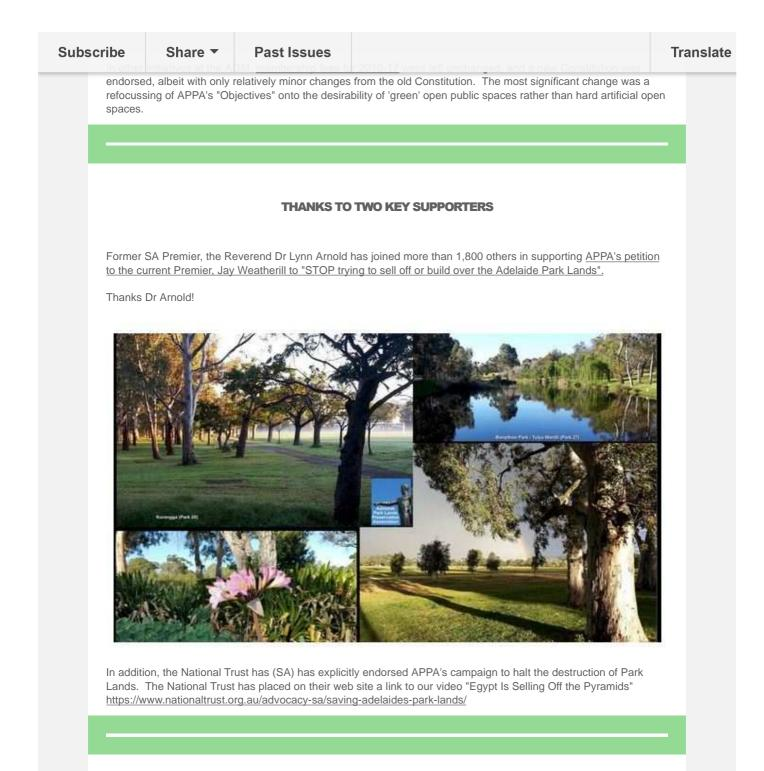
Learn more about the wildlife that shares your city. Participants are asked to bring a small torch, or headlamp.



The Annual General Meeting also saw some renewal in APPA's managing Committee. The 2016-17 Committee members, elected on 10 April are:


- President: Ian Gilfillan
- Secretary: Shane Sody
- Treasurer: Graham Pratt
- Committee Members (returning): Hero Weston, Damien Mugavin, Sarah Gilfillan, Hamish Ramsay, Marisha Noori and Walter Dollman.
- Committee Members (new): Michael Seager and Stephan Mavrakis.

In addition, a heartfelt thank you is extended to retiring Committee members Kyle Penick, and Jonathon Harry. Two days after the AGM, the new Committee elected Damien Mugavin to continue his role as vice-president for the coming year.



PHOTOS OF THE DAY

Recent highlights



- d) Playground, Kurangga (Park 20) off South Tce
- e) Botanic Gardens, Tainmuntilla (Park 11)

The Park Lands 'photo of the day' series has been running for more than 22 months, and **the collection of Park Lands photos now numbers more than 700**. We maintain (and gradually grow) 37 separate albums for each one of our 30 Parks, six squares (and one album for 'Alienations'). To browse the photos follow the link below to '<u>Our</u> <u>photos on Flickr'</u>.

Subscribe Sha	are ▼ Past Issues	Trans
	f	Y 2 2
	APPA on Facebook @ade	lelparklands APPA website Our photos on Flickr
f Share	Tweet	Forward
Copyright © Ade	laide Park Lands Preservatior	n Association, Inc. [2015] All rights reserved.
unsubscribe from	n this list update subscription	n preferences
MailC	Q :	
() late	nump.	