Past Issues

Translate

e-Gazette No. 052 - July, 2019

If this email is not displaying properly (e.g. if it's truncated or there are no pictures or videos) then click to view this email in your browser

HOW MANY PARK LANDS SUPPORTERS DO WE NEED?




In this newsletter:

- HOW MANY PARK LANDS SUPPORTERS DO WE NEED?
- A CALL TO ACTION
- SSSHH DON'T TALK ABOUT THE CROWS
- HOTELS ON PARK LANDS OPEN SEASON
- SIGNS OF APPRECIATION
- KUDOS FOR THE SOUTH PARK LANDS CREEK
- VIDEO OF THE MONTH JOSIE AGIUS PARK
- WHAT'S ON IN THE PARK LANDS
- TIME FOR A NEW LOGO?
- BRIEFLY, IN OTHER PARK LANDS NEWS
- PHOTOS OF THE DAY RECENT HIGHLIGHTS

TARGET: TENS OF THOUSANDS

The Adelaide Park Lands will be protected from rampant development only when sufficient numbers of South Australians demand that the Park Lands are protected.

Over the past few weeks, we've found out that in Hong Kong, it takes millions of protestors to get a cause noticed. (See photo above.) In South Australia, we've also found out how many voices are needed to prompt State Government intervention on a heritage issue.



<u>A Facebook page aiming to save "Shed 26"</u> at Port Adelaide from bulldozers had more than 2,000 supporters, but it wasn't enough to save the building.



Likewise, an 1863 Victorian villa, <u>"Moorfield" at North Plympton also was</u> <u>demolished recently despite attracting thousands of supporters who wanted it</u> preserved. A <u>petition to "protect South Australia's heritage from demolition"</u> has close to 5,000 signatures.

Past Issues

Translate



APPA's recent petition to save Tarntanya Wama (Park 26) from attack by a commercial hotel development at Adelaide Oval (<u>"No Pub In This Park"</u>) was also insufficient to provoke any re-think by the Premier, despite more than 1,800 signatures.



It seems the threshold to get noticed by the State Government action is much higher.

When <u>a petition to "Save the Thebarton Theatre"</u> reached 45,000 signatures, Premier Steven Marshall was prompted to respond. The petition is still growing, with more than 54,000 signatures, and the Thebarton Theatre is probably safe.

But as <u>this article in the Adelaide Review</u> points out, a groundswell of tens of thousands of supporters needed to protect a single heritage site, represents a very high bar for community activists.

What does the existence of this very high bar mean for the future of the Adelaide Park Lands?

We are waiting on the State Government to confirm whether or not the Park Lands will be acknowledged as a State Heritage area.

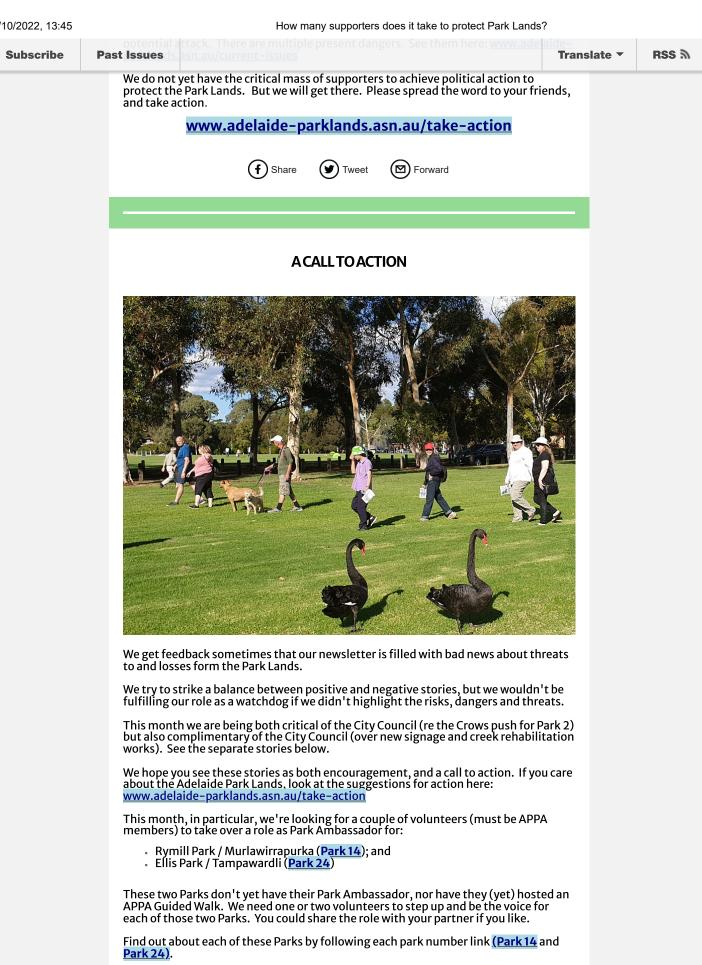
Heritage Minister David Speirs has been deliberating on that question since December last year. He hasn't responded to <u>our letter of 29 December</u> 2018 asking for a positive decision.



Do we need more than 40,000 people demanding action before the State Government will move to protect the Park Lands?

Probably we do. And we will get over that high bar, with your help. We believe that hundreds of thousands of South Australians cherish the Adelaide Park Lands and would want them protected. Most of them probably don't realise, yet, how the Park Lands are being whittled away.

Until we can reach and persuade that many people, every part of the Park Lands faces



Find out about the Guided Walk program at www.adelaide-parklands.asn, au/guided-walks




Past Issues

Translate **•**

SSSHH - DON'T TALK ABOUT IT

Some people prefer not to talk about an elephant in the room.

The Adelaide City Council won't talk about the herd of elephants that they're preparing to unleash on Park 2 of the Adelaide Park Lands.



After four months of secret negotiations with the Adelaide Football Club about a takeover of the Aquatic Centre, the Council last month released what it says are "<u>Guiding Principles</u>" to help the AFC to get what it wants – a multi–storey building on Park 2.

The Council would prefer that we didn't mention all the elephants unleashed by their "Guiding Principles".

But here are the elephants - the things that the Council's wish list doesn't cover - the things that (so far) the Council has refused to even put out for public feedback:

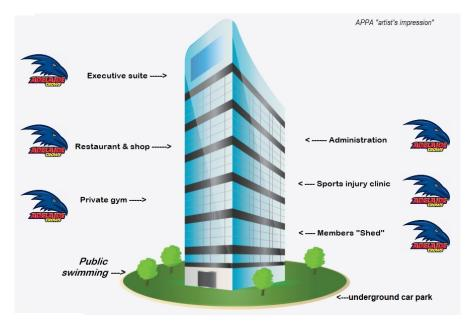
* An increase in car parking * Any limit on building height * New roadways into Park 2 * Removal of trees * New fences to protect designated training fields * High powered lighting for training fields * Cafes, bars and/or restaurants, competing against North Adelaide businesses * A Crows shop selling fan merchandise * A sports medicine clinic to compete with other clinics in commercial locations * The cost of pool access for school, club and community swim events * Any pool access for learn-to-swim classes * Child care at the Aquatic Centre * A private members-only gym * Facilities priced much higher than the Council currently charges.

Past Issues

Translate

We have no concerns about Blackfriars, or any and all community groups sharing the use of the sporting ovals in Park 2. That's what they're for. Nor should anyone object to the Adelaide Football Club using one or more of the ovals for training. Many of the sporting grounds in the Park Lands are licensed (and sub-licensed) to various schools and community groups. The grounds are always open for use by the public when the various licensees are not using them. No problem.

What we are focussed upon is the plan, currently being drawn up, for a new multistory private building. See below our own "artist's impression" which is based on a combination of what the Crows say that they want, and what the Council's Guiding Principles would permit.



Tell the City Councillors to round up their elephants and put them away. Contact a Councillor now, before it's too late. See how to contact them here:

www.adelaide-parklands.asn.au/crows

WHO DIDN'T VOTE FOR IT?

Not all City Councillors were prepared to unleash a herd of elephants. These four (below) thought that the public should be consulted before the Adelaide Football Club was invited to draw up expensive plans to fit the <u>Guiding Principles</u>.



This month, we've invited Councillor Robert Simms to share his views:

"When we are talking about public land, the public should always be consulted before plans are developed. While Council will have a right to reject any proposal from the Crows, I would have valued the opportunity to hear from the community their thoughts on whether such a project should even be entertained.

"This process highlights a growing problem in our city. There seems to be a belief, in some quarters, that the Park Lands are free land that can be made available to private enterprise, often with scant regard for public opinion.

"In a city that's plagued by vacant commercial land and buildings, the idea that the only option available to business is the Park Lands (public land) beggars belief.

Past Issues

How many supporters does it take to protect Park Lands?

Translate 🔻

RSS 3

Councillor Robert Simms (views are my own and do not purport to be those of Adelaide City Council)



Councillor Robert Simms with Denise Norton-Wangel on Tuesday 30 April at the official naming ceremony for Denise Norton Park / Pardipardinyilla (<u>Park 2</u>) the site of the proposed Crows corporate takeover.

There's no need to wait for the official glossy-brochure "consultation" in the Council's long-overdue "engagement plan".

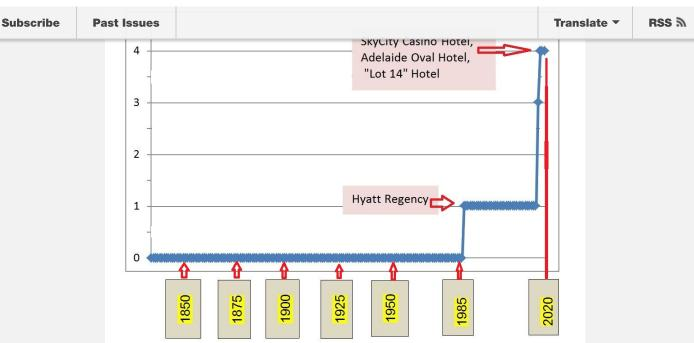
You can convey your views to <u>City Councillors</u>, and <u>to the Crows CEO</u> <u>Andrew Fagan</u>, before the footy club gears up its plans.

Find out more at

www.adelaide-parklands.asn.au/crows

f Share Tweet Forward

HOTELS ON PARK LANDS - IT'S OPEN SEASON



How many hotels have been permitted on the Adelaide Park Lands? Until the present State Government took office, only one, in 1985. The current State Government is allowing another three. What part of the word "Park" is so difficult to understand?

To be fair, the SkyCity Casino hotel (currently under construction) was approved by the former State Labor Government. However, the State Liberals were critical of the deal when they were in opposition, and they had a chance to walk away from it when they took office in March 2018, as we urged them to do.

However they were not prepared to rock the boat with the powerful gambling industry, so that when the Government changed after the State election in March 2018, the SkyCity Casino hotel was allowed to proceed.



Since then, the State Liberal Government has approved two more hotels on Park Lands. One at Adelaide Oval in <u>Park 26</u>, and the other on the former RAH site, misleadingly re-named "Lot Fourteen" in <u>Park 11</u>.

How many more will they allow? What's the limit?

You can read more about the Adelaide Oval hotel issue at <u>www.adelaide-</u> parklands.asn.au/oval-hotel

See the other current threats to Park Lands at www.adelaideparklands.asn.au/current-issues



Past Issues

Translate

SIGNS OF APPRECIATION



It's hard to miss the growing number of interpretive signs that have been emerging in the Adelaide Park Lands.

It's not a new initiative. These signs have been installed, one at a time, since 2014. However the pace seems to have accelerated this year, with 22 new signs installed, making more than 100 in total.

APPA congratulates the City Council for helping to spread awareness of the cultural and social history associated with each specific part of the Park Lands.

f Share	Tweet	🗹 Forward
\smile		\sim

KUDOS FOR THE SOUTH PARK LANDS CREEK





We're also praising the City Council this month, for the work carried out so far on the South Park Lands Creek.

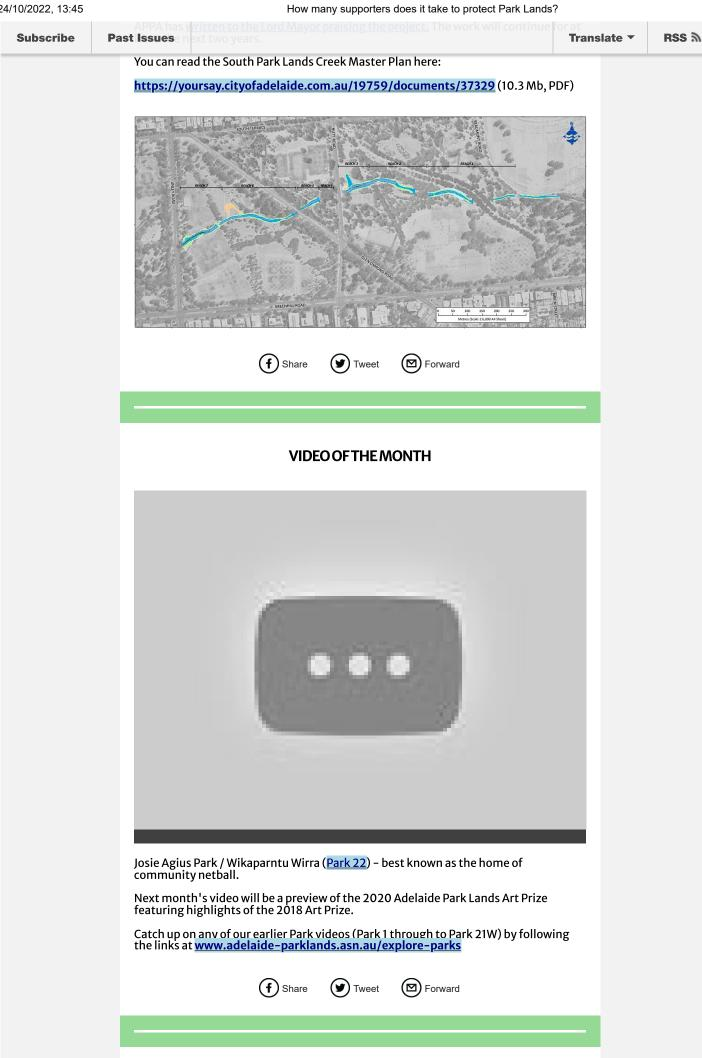
This is a massive undertaking, spread over a five-year period. In the current financial year alone, some \$800,000 has been allocated for the next stage.

The South Park Lands Creek is an artificial drainage channel, originally constructed in 1917. It drains water from the southern end of Victoria Park / Pakapakanthi (<u>Park 16</u>) across Parks <u>17</u>, <u>18</u>, <u>19</u> and <u>20</u>.

The rehabilitation does three things:

- Improve safety the old creek banks were very steep and hazardous. Falling into the creek was a real risk
- Improve biodiversity with reeds and other native plants
- Reduce flooding risk with a new wider creek bed.

See the photos (above) of creek sections before and after the rehabilitation works.



Past Issues

Translate ▼ RSS ふ

There are always events scheduled in the Park Lands, many of them free, and there are always opportunities to explore the Park Lands on your own, or with friends or family. Browse our "<u>Explore Parks</u>" pages for hints about interesting spots to visit. This month's featured opportunities are:









Tues-Wed: 10am - 9pm Thurs-Sun: 10am - 10pm

Prices vary. Click the pic for details

Parkrun – a free 5km run held every Saturday at 8am at Victoria Park / Pakapakanthi (Park 16) and also at the Torrens Weir in Park 27.

Try for a personal best or simply enjoy the Park setting without busting a gut!

Click the pic for details.



Jurassic Creatures

Interactive walk-through animatronic dinosaurs at Bonython Park / Tulya Wardli (<u>Park 27</u>) continues until 28 July.

Bookings essential - prices vary.

<u> Guided Walking Tour of the Adelaide</u>

Trained volunteer Garden Guides (from the Friends of the Botanic Gardens) conduct FREE guided walks, lasting about an hour-and-a-half. No booking required (unless in a group of five or more). Leave from outside the Visitor Information Centre at the Schomburgk Pavilion at 10.30am daily. Click the pic for details

Click the pic for details

Botanic Garden (Park 11)



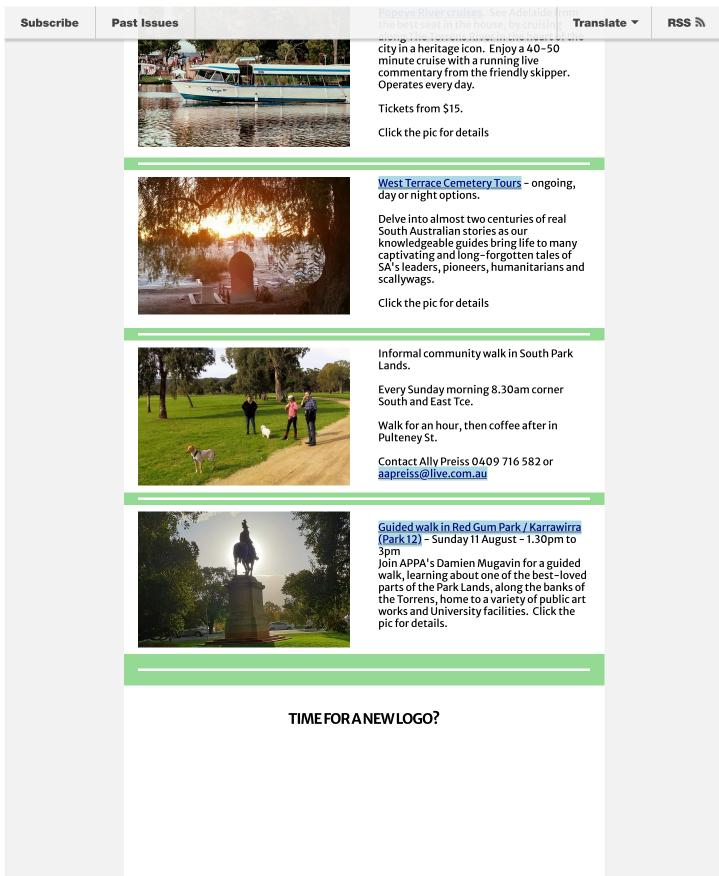


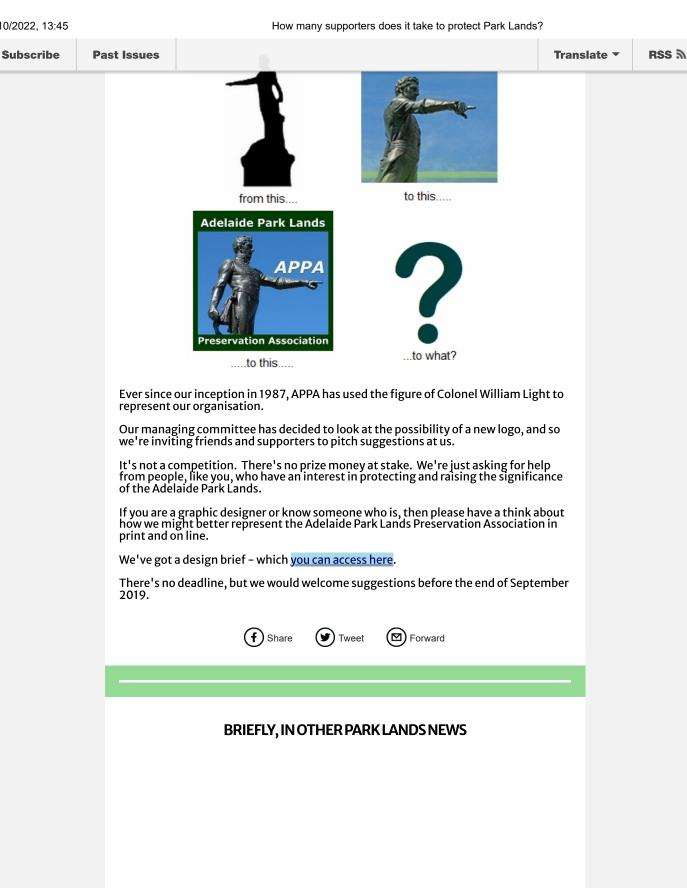
Visit the Adelaide–Himeji Garden in Peppermint Park / Wita Wirra (Park 18) Open from 8am to 5.30pm, seven days a week except during April to September when it closes at 4.30pm on weekends and public holidays.

The Garden contains features of profound religious significance to the Japanese people, and features designed to recall the beauty of nature. Entry is free.

24/10/2022, 13:45


How many supporters does it take to protect Park Lands?





Past Issues

Translate



Future proofing power of the Park Lands needs protecting

Our Park Lands are an internationally recognised asset we are blessed to have while climate change and urbanisation loom large - but they are at risk if we don't respect and protect them, writes Australian Institute of Architects SA Chapter President Tony Giannone.

"Hear, hear!" (we say) as he goes on to proclaim that the Park Lands are our most unique identity and that:

"Perhaps the search for an Adelaide identity should be more vested in the landscape and cultural heritage of the Parklands rather than anything we can produce in the built form."

Powerful words from one who designs buildings for a living!

Read the full article



Supporting genuine community engagement

APPA recently renewed its membership with Community Alliance S.A.

This is an umbrella organisation dedicated to "putting the people back into planning and development in SA."

They aim for genuine community engagement along with planning/development that is accountable, transparent and sustainable.

More information at https://communityalliancesa.org.au/

Subscribe Past Issues

Translate



Love's lost locks

Years after first being officially discussed by Adelaide City Council, the estimated 500 "love locks" on the Adelaide University footbridge in Park 12 are being removed.

The "love locks" started appearing on the footbridge in 2013. About half of them will be moved to a nearby public artwork called *Riverbank Love Knots*.

The remainder, which are too rusted and cannot be picked, will be thrown out.

Read the The Advertiser subscriber article



Alienations - now there's an official APPA list

For the first time, APPA has compiled a spreadsheet of Park Lands alienations, which will be used for future research and mapping.

The <u>"Alienations" page of our website</u> has been augmented with a spreadsheet that you can download, detailing each of 191 Park Lands alienations, dating from the oldest (Adelaide Gaol) to the newest (SkyCity Casino hotel). Each line of the spreadsheet contains a link to a photo of the alienation.

The spreadsheet will not ever be finished as we are adding to the list every week, and of course it will need to be revised every time buildings are replaced, enlarged, etc.

We have offered internships to two students at Adelaide University (studying Environmental Policy & Management) who will use the data in this spreadsheet in two separate research assignments. In addition, we have had an offer of help from a software engineer to map these alienations in Open Street Maps.

These resources will be valuable to help people understand how much of our Park Lands have been lost so far, and why it's so important to prevent further losses.

Translate

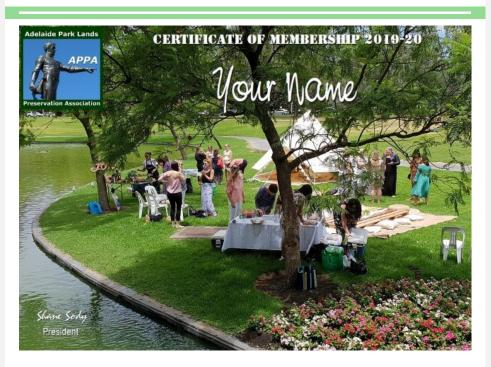


Who should manage the River Torrens? And how?

As mentioned in our <u>past two monthly newsletters</u>, APPA has been participating in a review of how the River Torrens is governed. APPA's Ted Jennings attended a workshop on July 14 at the City of Charles Sturt. The next workshop is scheduled for August 15, when the final two governance models will be adjusted and voted upon.

The aim of the workshops is to develop a new governance model, to break away from "business-as-usual" and design a better outcome for the River.

Models being voted on involve multi-level reporting to a governing agency to a more simplistic "round-table" model which has been used in other countries to govern long water courses.



JOIN US!

This is our membership certificate for 2019-20. We rely almost exclusively on annual membership fees to continue our Park Lands advocacy, so if you haven't already, please consider putting your money where your mouth is and backing APPA to keep up the Park Lands fight.


As a financial member of APPA, you receive:

- the priceless satisfaction of supporting APPA's work: free participation in our <u>monthly guided Park Lands walks</u>; eligibility to become a Park Ambassador and lead an annual guided walk
- <u>through one Park;</u> the responsibility to help guide APPA's activities through the <u>Annual General</u> Meeting; and a printable PDF membership certificate.

Those who've already paid their 2019-20 membership have already received one of these printable certificates.



Translate -



From the top:

a) Sunrise over the South Park Lands Creek in Carriageway Park / Tuthangga (Park 17) b) Jogging on the Park Lands trail through Bonython Park / Tula Wardli (Park 27) c) North Adelaide dog park in Bragg Park / Ngampa Yarta (Park 5) d) Sulphur-crested cockatoos on the banks of Botanic Creek in King Rodney Park /

Ityamai-itpina (<u>Park 15</u>) e) One of the police "greys" amongst the historic olive trees in Kate Cocks Park (part of <u>Park 27</u>)

The Park Lands "photo of the day" series has been running since May 2014, and **the collection of Park Lands photos gathered over more than five years now numbers over 1,900**. We maintain (and gradually grow) more than 40 separate albums: one for each numbered Park and Square, along with several albums for "Alienations". Contributions are very welcome! To find out more about any of these featured Parks, click the link to the Park number.

Despite being a National Heritage-listed place, the Adelaide Park Lands are not well protected by Federal environmental laws.

Past Issues the we've joined the Places You Love Alliance, to campaign along with 55 Translate

